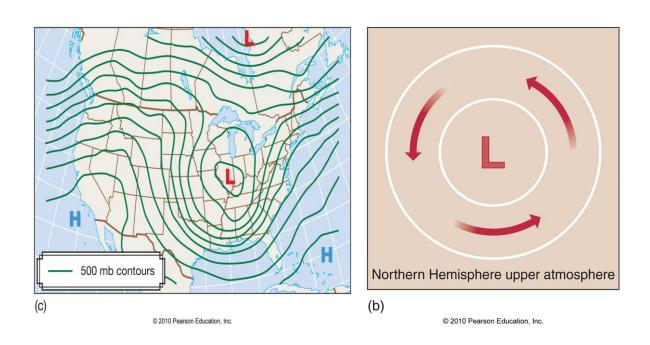
Chapter 4

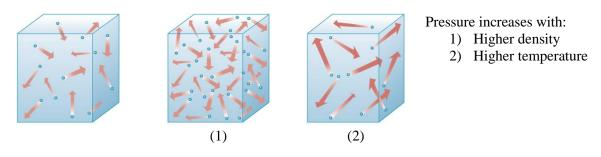
Atmospheric Pressure and wind



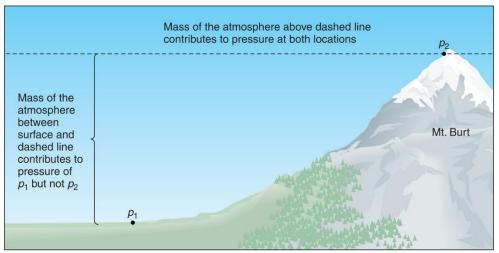
Chapter 4 Pressure and wind

Atmospheric Pressure General Characteristics

- Pressure is defined as force per unit area
- Pressure comes in different units:
 - Pascals(Pa), milibars(mb), inches of mercury (in Hg),
- pounds per square inch (psi)
- Pressure exists due to molecular collision

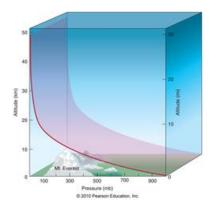


Pressure anywhere in the atmosphere is due to the weight of air above



© 2010 Pearson Education, Inc.


- Pressure decreases faster near the surface, less so aloft (due to higher density near surface)
- Ultimately due to compressibility



- The nature of atmospheric pressure explains much, including:
 - 1) My exploding bag of chips
 - 2) The gravity-defying upside-down cup of water (and the straw trick)

Measuring Pressure

Barometer – an instrument that measures pressure



Horizontal Pressure Distribution

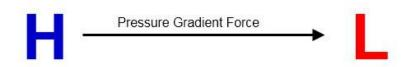
• Pressure gradients (change in pressure with distance) cause air to move

 \rightarrow Wind!!!

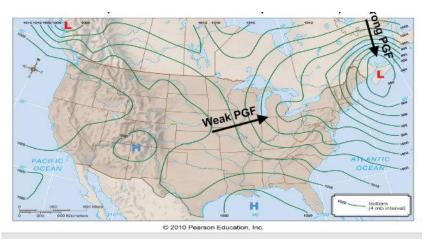
- This wind is a direct application of how force equals mass times acceleration (F=m*a)
- In the case of wind, the force (F) is the pressure gradient force

Pressure Gradient Force

• The pressure gradient force always points from HIGH pressure toward LOW pressure!!!



• Pressure is viewed horizontally using isobars (lines of constant pressure)



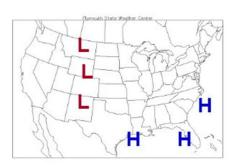
• Sea level pressure maps are a good weather analysis tool, but wait a second...



© 2010 Pearson Education, Inc.

If Station Pressures Were Used

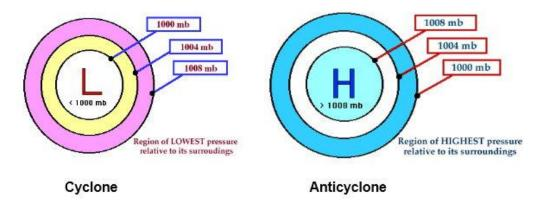
- Lower pressure in mountain areas
- Higher pressure in coastal areas
- Not a true picture of atmospheric effects



- Surface pressure observations are "reduced" to sea level (10 mb/100 meters is typical in lower atmosphere)
- These sea level pressure values are the numbers on sea level pressure maps

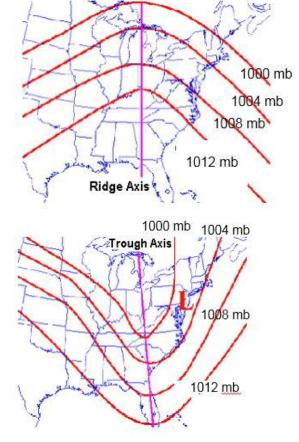
• The effects of elevation are removed, revealing a more useful horizontal pressure distribution

Lows and Highs

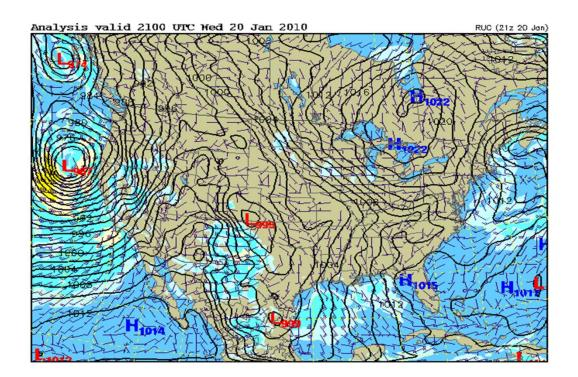


Ridges and Troughs

Ridge – a bow in isobars indicating a line of high pressure




Trough – a bow in isobars indicating a line of low pressure



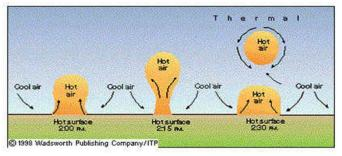
Vertical Pressure Distribution

- Pressure always decreases with height
 - ➢ Fastest near the surface
 - Vertical pressure gradients many times greater than horizontal pressure gradients



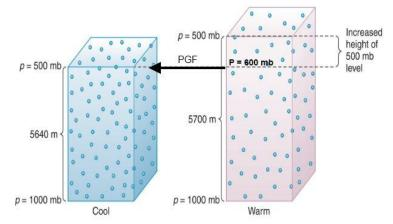
Hydrostatic Balance

- Hydrostatic balance (or equilibrium) is the balance between the pressure gradient and gravity forces in the vertical
 - > Exists almost always in the atmosphere
 - Exception is convection and thunderstorms

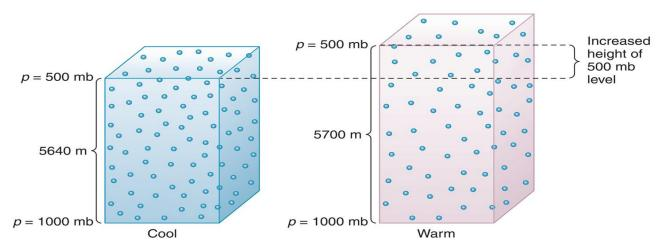


Horizontal Pressure Maps Aloft

• The height of a pressure level depends on temperature

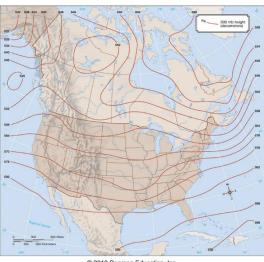


- Stronger temperature difference = stronger pressure gradients
- Higher heights mean higher pressure



The 500 mb Map

- Closer lines = larger slopes = stronger PGF
- Higher heights to the south (warmer)
- Ridges and troughs (Important they make the weather!)
- Lines of constant height = isohypse (isoheight)



© 2010 Pearson Education, Inc